

The London Resort Development Consent Order

BC080001

Environmental Statement

Volume 3: Figures

Figure 11.13 Night Views

Document reference: 6.3.11.13

Revision: 00

December 2020

Planning Act 2008

The Infrastructure Planning (Applications: Prescribed Forms and Procedure) Regulations 2009

Regulation 5(2)(a)

The Infrastructure Planning (Environmental Impact Assessment) Regulations 2017

Regulation 12(1)

[This page is intentionally left blank]





Grid Coordinates: 560318, 173705 Horizontal Field of View: 90° the environmental dimension partnership

Registered office: 01285 740427 www.edp-uk.co.uk info@edp-uk.co.uk

Www.edp-uk.co.uk

Www.edp-uk.co.uk

Www.edp-uk.co.uk

Www.edp-uk.co.uk

Www.edp-uk.co.uk

Info@edp-uk.co.uk

Info@edp-uk.co.uk Visualisation Type: 1

Make, Model, Sensor: Canon 5DS R, FFS aOD: 53.5m Enlargement Factor: 96% @ A1 width Focal Length: 50mm date drawing number drawn by checked QA JTF client drawing title date drawing number drawn by checked QA date date date drawing title date client drawing title drawing title drawing title date client London Resort Company Holdings Ltd London Resort Company Holdings Ltd drawing title Figure 11.13: Representative Night Views:



the environmental dimension partnership and mension pa

Grid Coordinates: 560318, 173705 Horizontal Field of View: 90° Visualisation Type: 1

Make, Model, Sensor: Canon 5DS R, FFS aOD: 53.5m Enlargement Factor: 96% @ A1 width Focal Length: 50mm

date drawing number drawn by checked QA JTF client drawing title drawing title date drawing number drawn by checked QA date date drawn by drawing title drawing title drawing title drawing title drawing title figure 11.13: Representative Night Views:



Grid Coordinates: 558597, 175225 Horizontal Field of View: 90° the environmental dimension partnership

Registered office: 01285 740427 www.edp-uk.co.uk info@edp-uk.co.uk

Www.edp-uk.co.uk

Www.edp-uk.co.uk

Www.edp-uk.co.uk

Www.edp-uk.co.uk

Www.edp-uk.co.uk

Info@edp-uk.co.uk

Info@edp-uk.co.uk Visualisation Type: 1

Make, Model, Sensor: Canon 5DS R, FFS a0D: 3.9m Enlargement Factor: 96% @ A1 width Focal Length: 50mm date drawing number drawn by checked QA JTF client drawing title date drawing number drawn by checked QA date date date drawing title figure 11.13: Representative Night Views:



the environmental dimension partnership dimension dimensio


Visualisation Type: 1

Grid Coordinates: 561570, 174605 Horizontal Field of View: 90°

Projection: Cylindrical Make, Model, Sensor: Canon 5DS R, FFS aOD: 13.5m

Enlargement Factor: 96% @ A1 width Focal Length: 50mm

date drawing number drawn by checked QA JTF client London Resort Company Holdings Ltd project title drawing title Figure 11.13: Representative Night Views drawing title Figure 11.13: Representative Night Views: Photoviewpoint 21



the environmental dimension partnership

Registered office: 01285 740427 www.edp-uk.co.uk info@edp-uk.co.uk

Registered office: 01285 740427 www.edp-uk.co.uk

Oscid Coordinates: 561163, 175615 Horizontal Field of View: 90° Direction of View: W Height of Camera: 1.6m Distance: 3m Make, Model, Sensor: Canon 5DS R, FFS a0D: 3.5m

Visualisation Type: 1

Orid Coordinates: 561163, 175615 Horizontal Field of View: 90° Direction of View: W Distance: 3m Make, Model, Sensor: Canon 5DS R, FFS a0D: 3.5m

Enlargement Factor: 96% @ A1 width Focal Length: 50mm

date drawing number drawn by checked QA JTF client drawing title drawing title date drawing number drawn by checked QA date date drawn by drawing title drawing title drawing title drawing title drawing title figure 11.13: Representative Night Views:



Projection: Cylindrical Make, Model, Sensor: Canon 5DS R, FFS aOD: 3.5m

Distance: 3m Enlargement Factor: 96% @ A1 width Focal Length: 50mm date drawing number drawn by checked QA JTF client drawing title date drawing number drawn by checked QA date drawn by checked QA date drawn by drawing title drawing title drawing title drawing title drawing title drawing title figure 11.13: Representative Night Views:



Grid Coordinates: 560533, 177531 Horizontal Field of View: 90° the environmental dimension partnership

Registered office: 01285 740427 www.edp-uk.co.uk info@edp-uk.co.uk

Www.edp-uk.co.uk

Www.edp-uk.co.uk

Www.edp-uk.co.uk

Www.edp-uk.co.uk

Www.edp-uk.co.uk


Info@edp-uk.co.uk

Info@edp-uk.co.uk Visualisation Type: 1

Make, Model, Sensor: Canon 5DS R, FFS a0D: 2.8m

Enlargement Factor: 96% @ A1 width Focal Length: 50mm

date drawing number drawn by checked QA JTF client drawing title drawing title date drawing number drawn by checked QA date date drawn by drawing title drawing title drawing title drawing title drawing title figure 11.13: Representative Night Views:



the environmental dimension partnership dimension partnership and partnership dimension dime

Projection: Cylindrical Make, Model, Sensor: Canon 5DS R, FFS aOD: 2.8m

Distance: 697m Enlargement Factor: 96% @ A1 width Focal Length: 50mm date drawing number drawn by checked QA JTF client drawing title drawing title date drawing number drawn by checked QA date date drawn by drawing title drawing title drawing title drawing title drawing title figure 11.13: Representative Night Views:




Visualisation Type: 1

Grid Coordinates: 563892, 178502 Horizontal Field of View: 39.6°

Enlargement Factor: 100% @ A3

Make, Model, Sensor: Canon 5DS R, FFS aOD: 24.2m Focal Length: 50mm date drawing number drawn by checked QA JTF client drawing title drawing title date drawing number drawn by checked QA date date drawn by drawing title drawing title drawing title drawing title drawing title figure 11.13: Representative Night Views:




the environmental dimension partnership dimension dimens

Make, Model, Sensor: Canon 5DS R, FFS aOD: 102.4m

Enlargement Factor: 96% @ A1 width Focal Length: 50mm

date drawing number drawn by checked QA JTF client drawing title drawing title date drawing number drawn by checked QA date date drawn by drawing title drawing title drawing title drawing title drawing title figure 11.13: Representative Night Views:



Visualisation Type: 1

Grid Coordinates: 561320, 171977 Horizontal Field of View: 90°

Make, Model, Sensor: Canon 5DS R, FFS a0D: 28.5m

Enlargement Factor: 96% @ A1 width Focal Length: 50mm



the environmental dimension partnership

Registered office: 01285 740427 www.edp-uk.co.uk info@edp-uk.co.uk

Www.edp-uk.co.uk

Www.edp-uk.co.uk

Www.edp-uk.co.uk

Www.edp-uk.co.uk

Info@edp-uk.co.uk

Info@edp-uk.co.uk

Info@edp-uk.co.uk

Visualisation Type: 1

Grid Coordinates: **561083, 173372** Horizontal Field of View: **90°**

Make, Model, Sensor: Canon 5DS R, FFS aOD: 33.3m Enlargement Factor: 96% @ A1 width Focal Length: 50mm

date drawing number drawn by checked QA JTF client drawing title drawing title date drawing number drawn by checked QA date date drawn by drawing title drawing title drawing title drawing title drawing title figure 11.13: Representative Night Views:





Visualisation Type: 1

Grid Coordinates: **561083, 173372** Horizontal Field of View: **90°**

Make, Model, Sensor: Canon 5DS R, FFS aOD: 33.3m Enlargement Factor: 96% @ A1 width Focal Length: 50mm

date drawing number drawn by checked QA JTF client drawing title drawing title date drawing number drawn by checked QA date date drawn by drawing title drawing title drawing title drawing title drawing title figure 11.13: Representative Night Views:





© The Environmental Dimension Partnership Ltd

This sheet has been exported at low quality. High resolution copies are also available upon request



the environmental dimension partnership dimension dimens

Projection: Cylindrical Make, Model, Sensor: Canon 5DS R, FFS aOD: 105m

Direction of View: NW Distance: 5.75km Enlargement Factor: 96% @ A1 width Focal Length: 50mm date drawing number drawn by checked QA JTF client drawing title drawing title date drawing number drawn by checked QA date date drawn by drawing title drawing title drawing title drawing title drawing title figure 11.13: Representative Night Views: